

Planning
Committee Meeting

05 December 2023



Item 3a

22/01243/FULMAJ

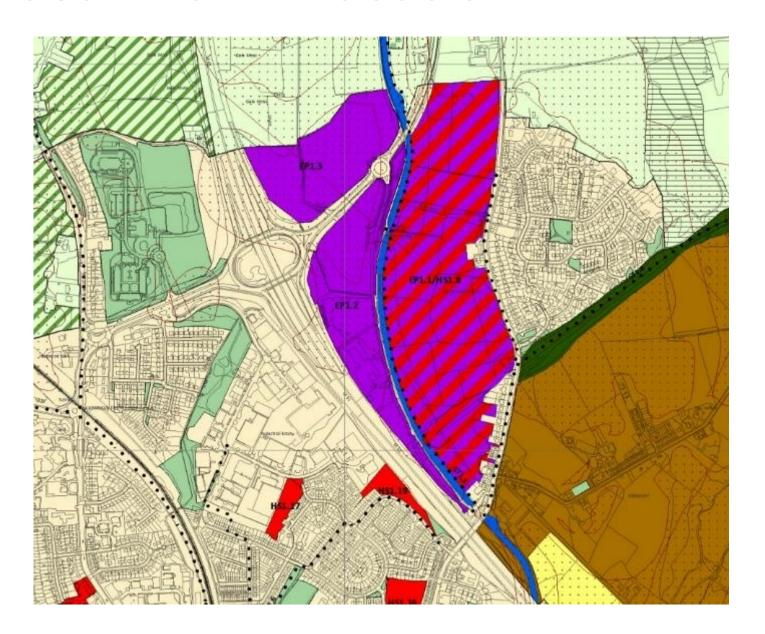
Land To The West Side Of Blackburn Road, Chorley

Detailed planning application for an employment development (comprising a range of buildings in Use Classes E(g), B2 and B8), including new access of A674, internal circulation, parking, servicing, landscaping and ancillary works

Location plan



Local Plan Allocation



Aerial photo



Site Plan




Landscape Strategy Plan



Entrance visual



Cladding colour options



Proposed Front Elevation (West) A1 to A10) Green Cladding

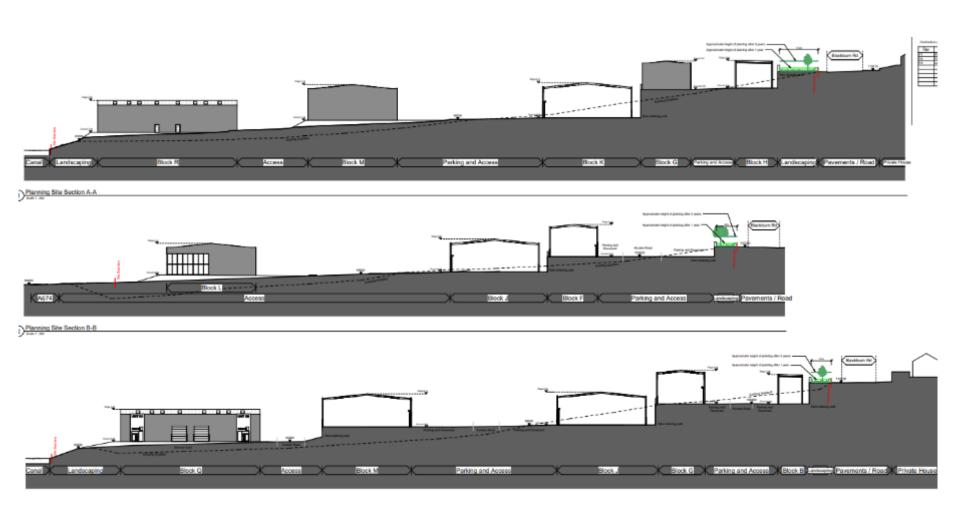


2) Proposed Front Elevation (West) A1 to A10) Green Cladding Option 2

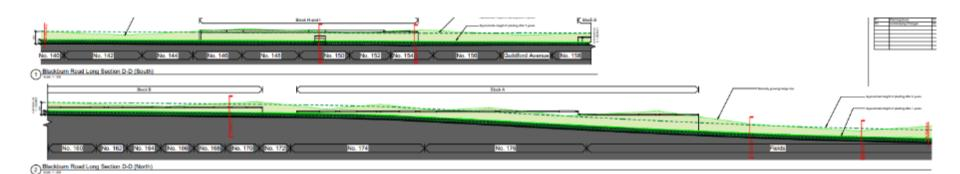


Proposed Front Elevation (West) A1 to A10) Grey Cladding

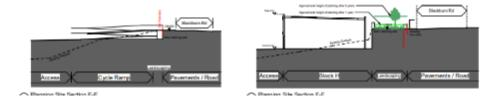
Site sections



Site sections

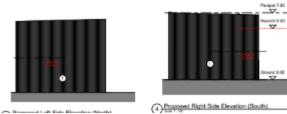


Refer to drawing number 1208-02-P40 for



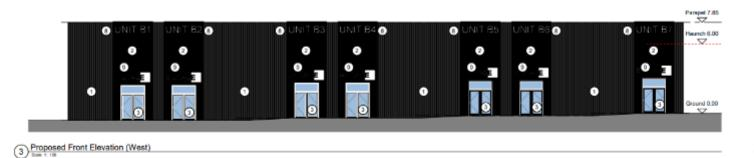
Block A elevations





The class for the format companie basing from their TSC


Block B elevations



Haurch 6.50
Ground 0.00

5 Proposed Right Side Elevation (South)





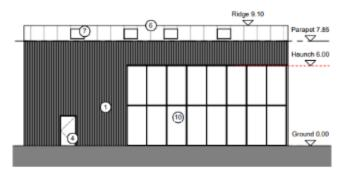
6 Proposed Left Side Elevation (North)

Proposed Rear Elevation (East)

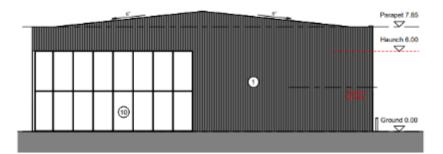
Block L elevations



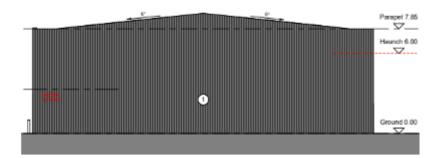
Proposed Front Elevation (East)



Proposed Rear Elevation (West)

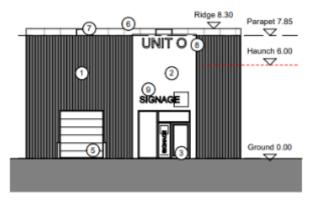


Proposed Left Side Elevation (South)

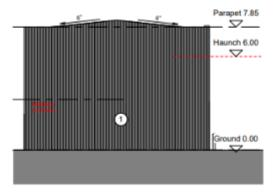


Proposed Right Side Elevation (North)

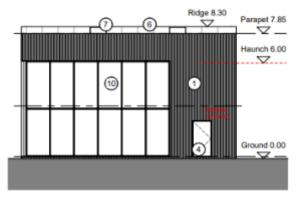
Block O elevation



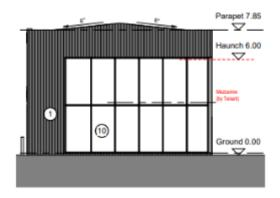
Proposed Front Elevation (East)



Proposed Left Side Elevation (South)

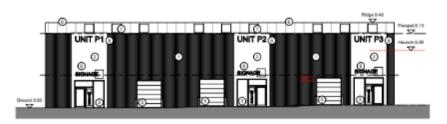



Proposed Rear Elevation (West)



Proposed Right Side Elevation (North)

Block P elevations



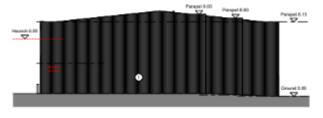


Proposed Front Elevation (East)

Proposed Rear Elevation (West)



Proposed Left Side Elevation (South)



Proposed Right Side Elevation (North)

Vaterials Legand

On the Control Park Street Security Control

Trades Casalina Family Householder For Community Casalina Family

Protection-burn, rate lights and heights and of Statings: 190; allunia

....

Designation of the state and a security facings.

O Dellar Investoration

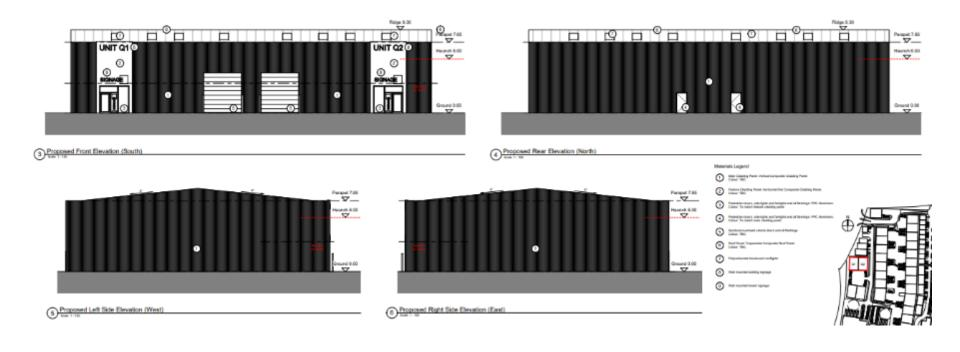
0

0 .----

8) Will record hitting opinion

(i) Material State Springs

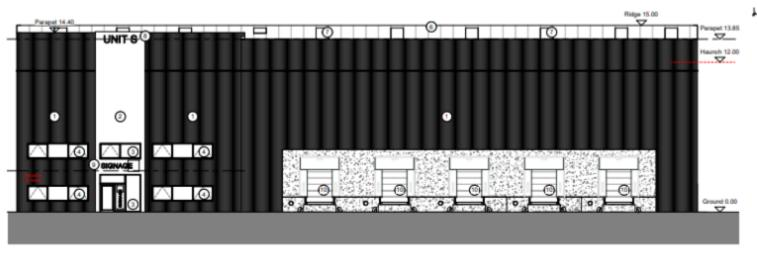
Block Q elevations



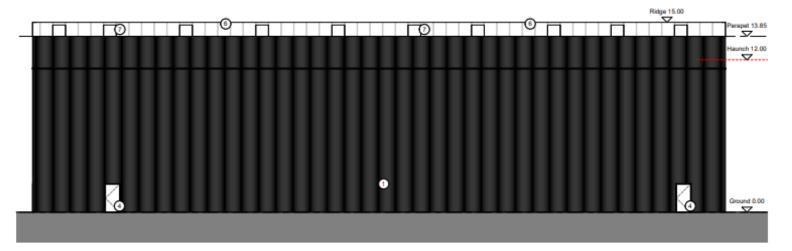
Block R elevations



Block S elevations



Proposed Front Elevation (North)



View from Guildford Avenue



Site photo



Site photo




Site photo



Blackburn Road



Blackburn Road



Photoviewpoints at the canal



Photoviewpoint 1: Taken from Blackburn Brow and the entrance of the Charley Loop towards the direction of the site Distance from site: 80m Coordinates: X: 359112 Y: 419709

